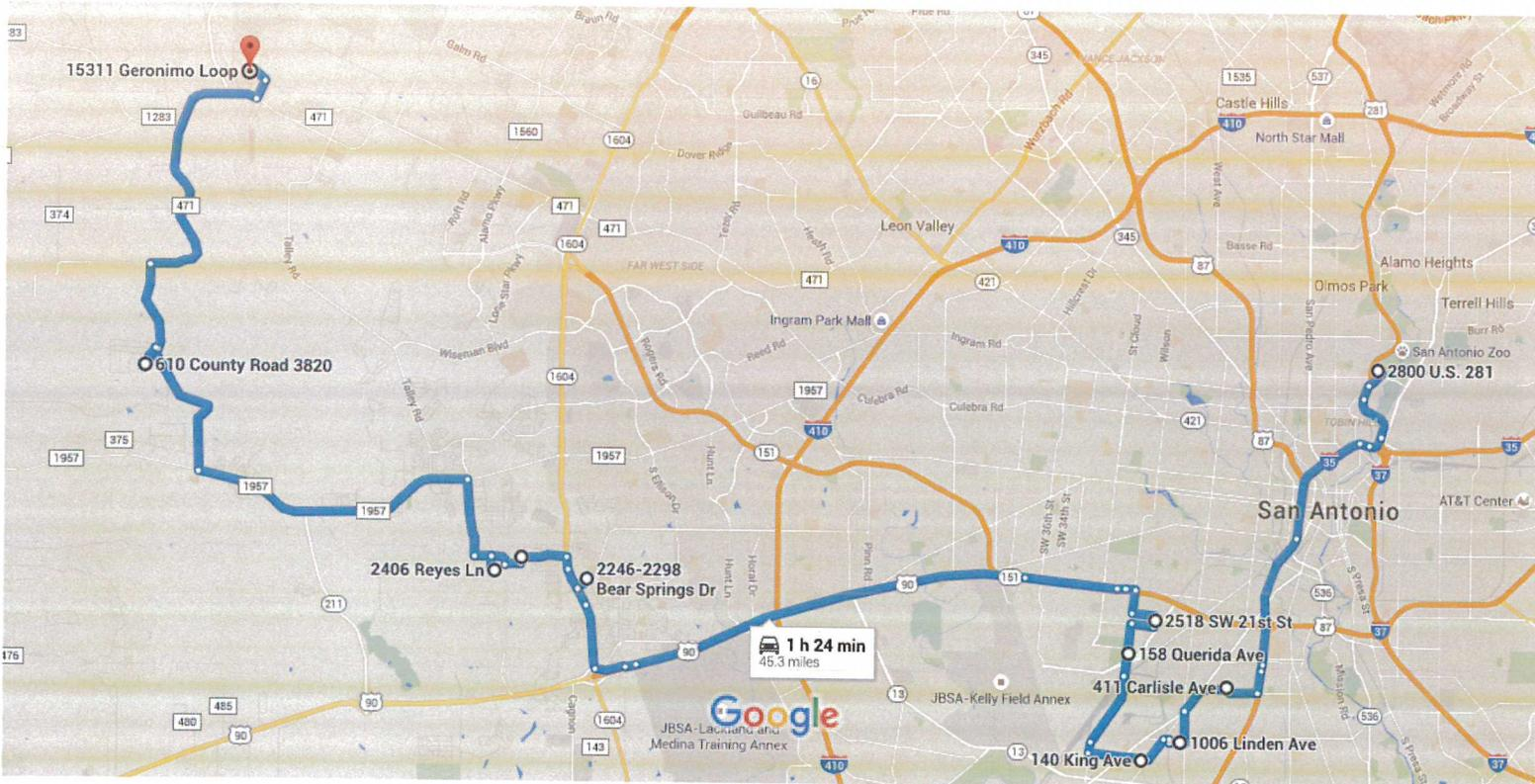




2800 U.S. 281, San Antonio, TX 78212 to 15311 Geronimo Loop, San Antonio, TX 78254 Drive 45.3 miles, 1 h 24 min



Map data ©2015 Google 2 mi

2800 U.S. 281

San Antonio, TX 78212

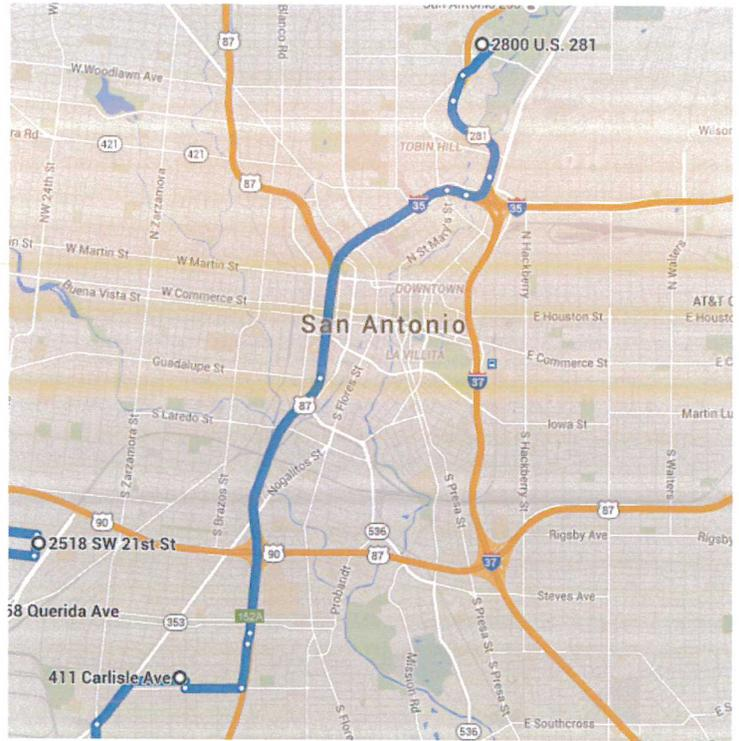
Get on US-281 S

- ↑ 1. Head east on Alvin St toward N St Mary's St 3 min (0.6 mi)
- ➡ 2. Turn right onto N St Mary's St 410 ft
- ⤴ 3. Slight left to merge onto US-281 S 0.3 mi



Take I-35 S to Interstate 35 Access Rd. Take exit 152A from I-35 S

- 6 min (5.9 mi)
- 4. Merge onto US-281 S
- 0.8 mi
- 5. Take the Interstate 35 S exit toward Laredo
- 0.3 mi
- 6. Merge onto I-35 S
- 0.2 mi
- 7. Keep left at the fork to stay on I-35 S, follow signs for Laredo
- 2.1 mi
- 8. Keep left at the fork to continue on I-10 E/I-35 S
 - Continue to follow I-35 S
- 2.3 mi
- 9. Take exit 152A toward Division Ave
- 489 ft



Continue on Interstate 35 Access Rd. Take Division Ave to Carlisle Ave

- 3 min (1.0 mi)
- 10. Merge onto Interstate 35 Access Rd
- 0.4 mi
- 11. Turn right onto Division Ave
- 0.5 mi
- 12. Turn right onto Orey Ave
- 344 ft
- 13. Turn left at the 1st cross street onto Carlisle Ave
 - Destination will be on the right
- 262 ft



12 min (7.5 mi)

411 Carlisle Ave

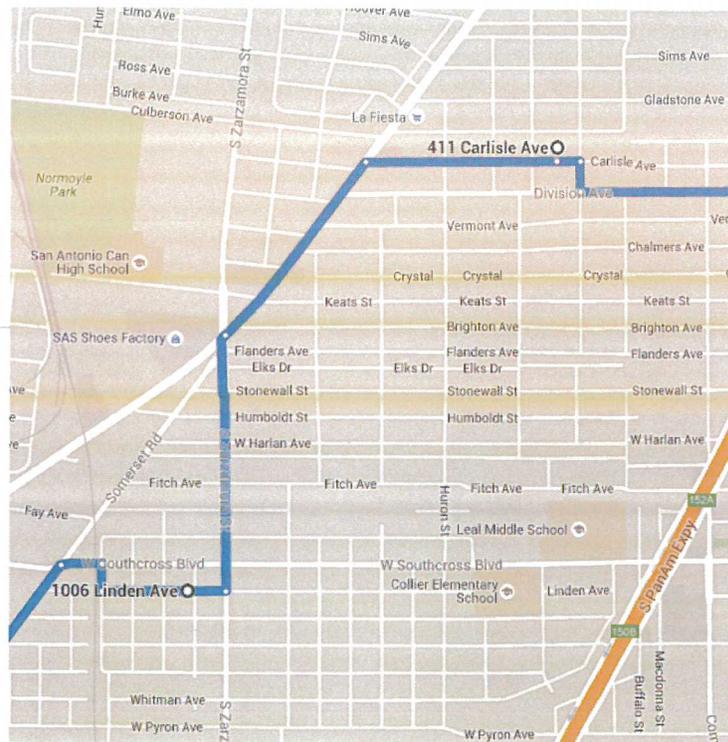
San Antonio, TX 78225

- 14. Head west on Carlisle Ave toward Ferndale St

0.4 mi

- 15. Turn left onto Nogalitos St 0.5 mi
- 16. Turn left onto S Zaramora St 0.5 mi
- 17. Turn right onto Linden Ave 430 ft
i Destination will be on the left

6 min (1.5 mi)

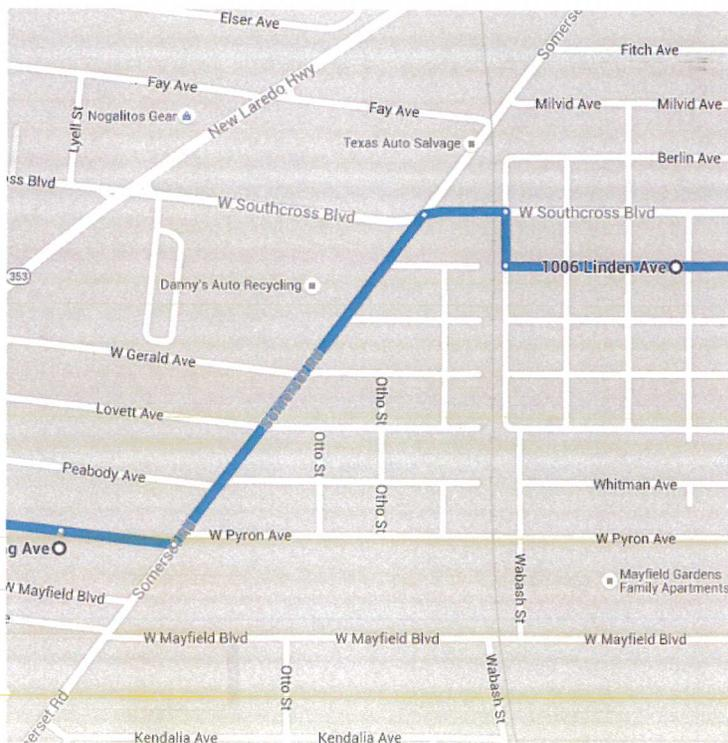


1006 Linden Ave

San Antonio, TX 78211

- 18. Head west on Linden Ave toward Votaw St 0.2 mi
- 19. Turn right onto Wabash St 305 ft
- 20. Turn left at the 1st cross street onto W Southcross Blvd 469 ft
- 21. Slight left onto Somerset Rd 0.4 mi
- 22. Turn right onto King Ave 0.1 mi
i Destination will be on the left

3 min (0.9 mi)

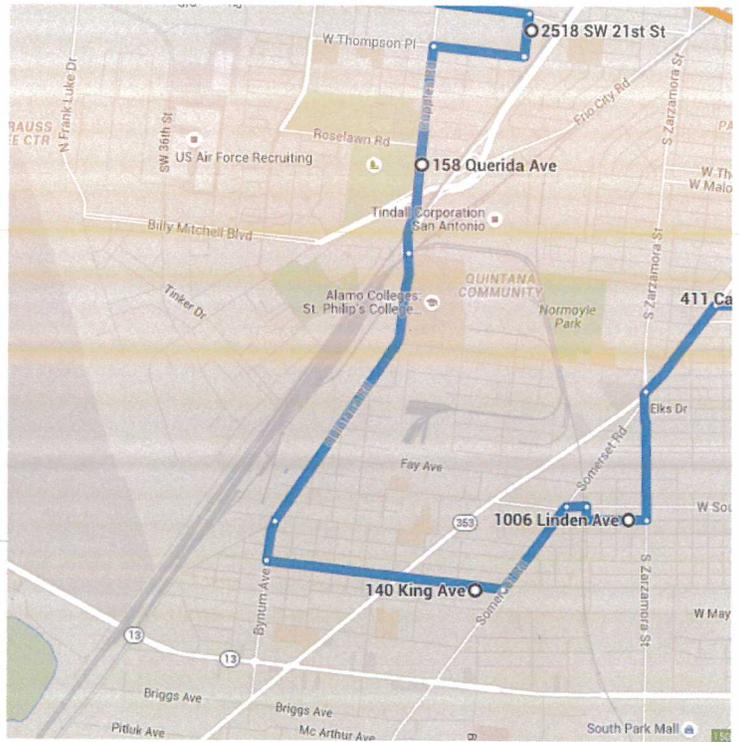


140 King Ave

San Antonio, TX 78211

- ↑ 23. Head west on King Ave toward Rankin St
0.9 mi
- ↘ 24. Turn right onto Bynum Ave
0.2 mi
- ↘ 25. Use any lane to turn slightly right onto Quintana Rd
1.3 mi
- ↙ 26. Keep left to continue on Cupples Rd
0.4 mi
- ↘ 27. Turn right onto Querida Ave
43 ft
Destination will be on the right

8 min (2.8 mi)



158 Querida Ave

San Antonio, TX 78226

- ↑ 28. Head west on Querida Ave toward Cupples Rd
43 ft
- ↘ 29. Turn right onto Cupples Rd
0.5 mi
- ↘ 30. Turn right onto W Thompson Pl
0.4 mi
- ↙ 31. Turn left onto SW 21st St
0.1 mi
Destination will be on the right

3 min (1.0 mi)



2518 SW 21st St

San Antonio, TX 78226

Get on US-90 W from Kirk Pl and Cupples Rd

- 3 min (1.2 mi)
↑ 32. Head north on SW 21st St toward Pillar Oaks
- 361 ft
↶ 33. Turn left onto Kirk Pl
- 0.4 mi
↷ 34. Turn right onto Cupples Rd
- 0.4 mi
↶ 35. Turn left onto Brady Blvd
- 0.2 mi
⤴ 36. Take the ramp on the left onto US-90 W
- 0.2 mi

